Drain: BUSS JOHNSON	Drain # 50
Improvement/Arm: Conten crossic	Drain #: <u>52</u>
Operator: J. UVIJGSTCAL	G-BROOKSTONE PHASE I
Drain Classification: Urban/Rural	Year Installed: 1003

GIS Drain Input Checklist

•	Pull Source Documents for Scanning	- for f
•	Digitize & Attribute Tile Drains	10
•	Digitize & Attribute Storm Drains	
•	Digitize & Attribute SSD	
•	Digitize & Attribute Open Ditch	
•	Stamp Plans	
•	Sum drain lengths & Validate	-
•	Enter Improvements into Posse	Im / fing
•	Enter Drain Age into Posse	100
•	Sum drain length for Watershed in Posse	
•	Check Database entries for arrows	



Kenton C. Ward, Surveyor Phone (317) 776-8495 Fax (317) 776-9628

Suite 188 One Hamilton County Square Noblesville, Indiana 46060-2230

February 20, 2003

To: Hamilton County Drainage Board

Re: Bliss Johnson Drain, Conner Crossing of Noblesville, Brookstone Phase One Relocation

Attached is a petition and plans for the proposed relocation of the Bliss Johnson Drain. The relocation is being proposed by Primrose Development, LLC. The proposal is to intercept the original Bliss Johnson Drain as constructed in 1939 at or near Station 36+10. The Johnson Drain shall be rerouted through the new storm system to be constructed as Conner Crossing of Noblesville, Brookstone Phase One. The drain shall connect to the new system being constructed as Conner Crossing of Noblesville, Phase One Entry. This shall be at the retention area located in Common Area "H". This shall replace the original Johnson Drain to Sta. 44+50.

This line will consist of the following:

21" RCP 337 ft 27" RCP 33 ft Open Ditch 180 ft 48" RCP 817 ft

The total length of new tile shall be 1,524 feet. The 840 feet of original drain between Sta. 36+10 and Sta. 44+50 shall be vacated. This proposal will add an additional 684 feet to the drains total length.

The pipe sections of the new drain shall be those lengths between structures 705 to 706; 706 to 707; 707 to 708; 708 to 709; 720 to 721; 721 to 722; 722 to 723; 723 to 724; and 724 to 725. An arm will be constructed and will be part of the Johnson Drain from Structure 735 to 736 and 736 to 737.

The open ditch portion of the above listed line will be the straight line distance between Structures 720 and 709 and Structure 709 to 735 in Common Area "K".

The retention pond located in Common Area "K" is not to be considered part of the regulated drain for maintenances purposes, but only for conveyance. Only the inlet and outlet will be maintained as part of the regulated drain. The maintenance of the pond will be the responsibility of the Homeowners Association or the City of Noblesville. The Board will however, retain jurisdiction for ensuring the storage volume for which the lake was designed will be retained. Thereby, allowing no fill or easement encroachments.

The cost of the relocation is to be paid by Primrose Development. Because the project is to be paid by the petitioner and is within the boundaries of the petitioner's property, the project falls under the requirements as set out in IC 36-9-27-52.5. Therefore, a hearing is not required for the petition.

The petitioner will be providing the Performance Bonds upon approval by the Board.

Lots within the subdivision shall be assessed at \$35.00, roads at \$10.00 per acre and common areas at \$5.00 per acre, with a \$35.00 minimum as set at hearing on April 23, 2001.

Parcels assessed for this drain may be assessed for the Sly Run Drain at sometime in the future.

I believe this proposed drain meets the requirements for Urban Drain Classification as set out in IC 36-9-27-67 to 69. Therefore, this drain shall be designated as an Urban Drain.

I recommend that upon approval of the above-proposed drain that the Board also approve the attached non-enforcement request. This request is for the reduction of the regulated drain easement to those easement widths as shown on the secondary plat Conner Crossing of Noblesville, Brookstone Phase I as recorded in the office of the Hamilton County Recorder.

I recommend approval by the Board at this time.

Kenton C. Ward

Hamilton County Surveyor

KCW/llm

HAMILTON COUNTY DRAINAGE BOARD NOBLESVILLE, INDIANA

IN RE:	Conner Crossing of Noblesville: Brookston Phase One)
	Hamilton County, Indiana	

PETITION FOR RELOCATION RECONSTRUCTION

_	Primrose I	Development LLC	·		(hereinafter "Petitioner"),	
Here	Hereby petitions the Hamilton County Drainage Board for authority to relocate and improve a					
secti	section of the Bliss Johnson Drain, and in support of					
said	petition adv	vises the Board th	at:			
1.	Petitioner	owns real estate t	hrough which a	portion of the Bl	iss Johnson	
	Drain runs	3.				
2.	Petitioner	plans to develop	ts real estate wi	th ponds, building,	utilities, storm drains,	
	sanitary se	ewers and other st	ructures.			
3.	Petitioner'	's proposed develo	opment of its rea	al estate will requir	e relocation and re	
	construction	on of a portion of	the Bliss John	son	Drain, as	
	specificall	ly shown on engin	eering plans and	d specifications file	ed with the Hamilton	
	County Su	ırveyor.				
4.	The work	necessary for the	proposed reloca	tion and reconstruc	ction will be undertaken at	
	the sole ex	opense of the Petit	ioner and such	work will result in	substantial improvement to	
	the Blis	s Johnson		_ Drain, without co	ost to other property owners	
	on the wat	tershed of theE	liss Johnson		Drain.	
5.	Proposed i	relocation and rec	onstruction will	not adversely affe	ct other land owners within	
	the drainag	ge shed.				
6.	Petitioner	requests approval	of the proposed	l relocation and rec	construction under	
	IC36-9-27	<i>l</i> -52.5.				
	WHEREF	ORE, Petitioner	requests that an	Order issued from	the Hamilton County	
Drainage Board authorizing relocation and reconstruction of the Bliss Johnson						
Drain, in conformance with applicable law and plans and specifications on file with the Hamilton						
Cou	inty Surveyo	or.		Jame L	White Dm.	
					hite - General Manager	
				James W	hite - General Manager	

 $N: \verb|\DOCS| CIVIL| FORMS \verb|\HAMILTONDRAINAGEAPPL.doc| \\$

,一直是1000年,1970年,1970年,1970年,1970年,1970年,1970年,1970年,1970年,1970年,1970年,1970年,1970年,1970年,1970年,1970年,1970年,1970年	engineers estima	terals to be the second of the	en representations	A second	
PROJECT: Comer Crossing of					
Reconstruction of LOCATION Hamilton County	the Bliss Johnso	n Legal D	rain ************************************		
	And the same of th			and the second	
DESCRIPTION	QUANTITY	UNIT	UNIT	PRICE	TOTAL
Brookston Phase One					
STORM					\$118,779.10
EROSION CONTROL					\$2,178.00
Cottage Grove Phase One					
STORM					\$76,182.70
EROSION CONTROL	·				\$1,072.50
Phase One Entry					
STORM					\$91,696.00
EROSION CONTROL					\$1,712.70
					ţ, v.
m o m i v					
TOTAL					\$291,621.00

I certify that this estimate was prepared under my supervision and that it represents an estimate of costs for materials and labor to make the improvements shown on the construction plans and is based on standard methods of estimating such costs effective at the time the estimate was prepared.

Brandon T. Burke, P.E

The Schneider Corporation

12821 E. New Market Street, Suite 100

Carmel, IN 46033

|::



CERTIFICATE OF COMPLETION AND COMPLIANCE

TO: HAMILTON COUNTY SURVEYOR

RE: Conner Crossing of Noblesville – Brookston Phase One Legal Drain

I hereby certify that:

1. I am a Register Engineer in the State of Indiana

- 2. I am familiar with the plans and specifications for the above referenced subdivision.
- 3. I have personally observed and supervised the completion of the Drainage Facilities for the above referenced subdivision, and
- 4. To the best of my knowledge, information and belief, the Drainage Facilities within the subdivision has been installed and completed in conformity with all plans and specifications.

Signature:	Date: 7-28-04
Type or print name:	Brandon T Burke, P.E.
Business /Address:	The Schneider Corporation
	12821 E. New Market Street, Suite 100, Carmel, IN 46032
Telephone: (317) 5	69-8112

INDIANA REGISTRATION NUMBER

PE 10000075

SEAL







Kenton C. Ward, Surveyor 'Phone (317) 776-8495 'Fax (317) 776-9628

Suite 188 One Hamilton County Square Noblesville, Indiana 46060-2230

To: Hamilton County Drainage Board

June 1, 2006

203

Re: Bliss Johnson Drain: Brookstone Phase I Relocation

Total:

Attached are as-builts, certificate of completion & compliance, and other information for Brookstone Phase I Relocation. An inspection of the drainage facilities for this section has been made and the facilities were found to be complete and acceptable.

During construction, changes were made to the drain, which will alter the plans submitted with my report for this drain-dated February 20, 2003. The report was approved by the Board at the hearing held March 24, 2003. (See Drainage Board Minutes Book 7, Pages 16-17) The changes are as follows:

	in thangs are as lone, is,						
Structure:	Length:	Size	Material:	Up Invert:	Dn_Invert	Grade:	Changes(ft):
709-708	34	48	RCP	827.05	826.94	0.32	2
708-707	140	48	RCP	826.94	826.81	0.09	-1
707-706	76	48	RCP	826.81	826.52	0.38	2
706-705	170	48	RCP	826.52	826.06	0.27	-4
725-724	147	24	RCP	828.11	827.86	0.17	2
724-723	122	24	RCP	827.86	827.63	0.19	-3
723-722	72	24	RCP	827.63	827.34	0.4	
722-721	151	24	RCP	827.34	827.07	0.18	-1
721-720	28	27	RCP	826.95	826.88	0.25	-5
737-736	122	48	RCP	827.3	827.2	0.08	5
736-735	171	48	RCP	827.2	827.05	0.09	-13
RCP Pipe Totals:						Other Drain:	
24	492					Open	203

48 713 Total: 1233

27

28

The length of the drain due to the changes described above is now 1436 feet.

The non-enforcement was approved by the Board at its meeting on March 24, 2003 and recorded under instrument #200400083086.

The following sureties were guaranteed by Bond Safeguard Insurance Company and released by the Board on its November 8, 2004 meeting and September 26, 2005 meeting.

Bond-LC No: 5006806 **Bond-LC No:** 5012784

Insured For: Reconstruction Insured For: Drains & outfall str.

Amount: \$291,621.00 **Amount:** \$25,551.00

Issue Date: November 21, 2003 Issue Date: October 8, 2004

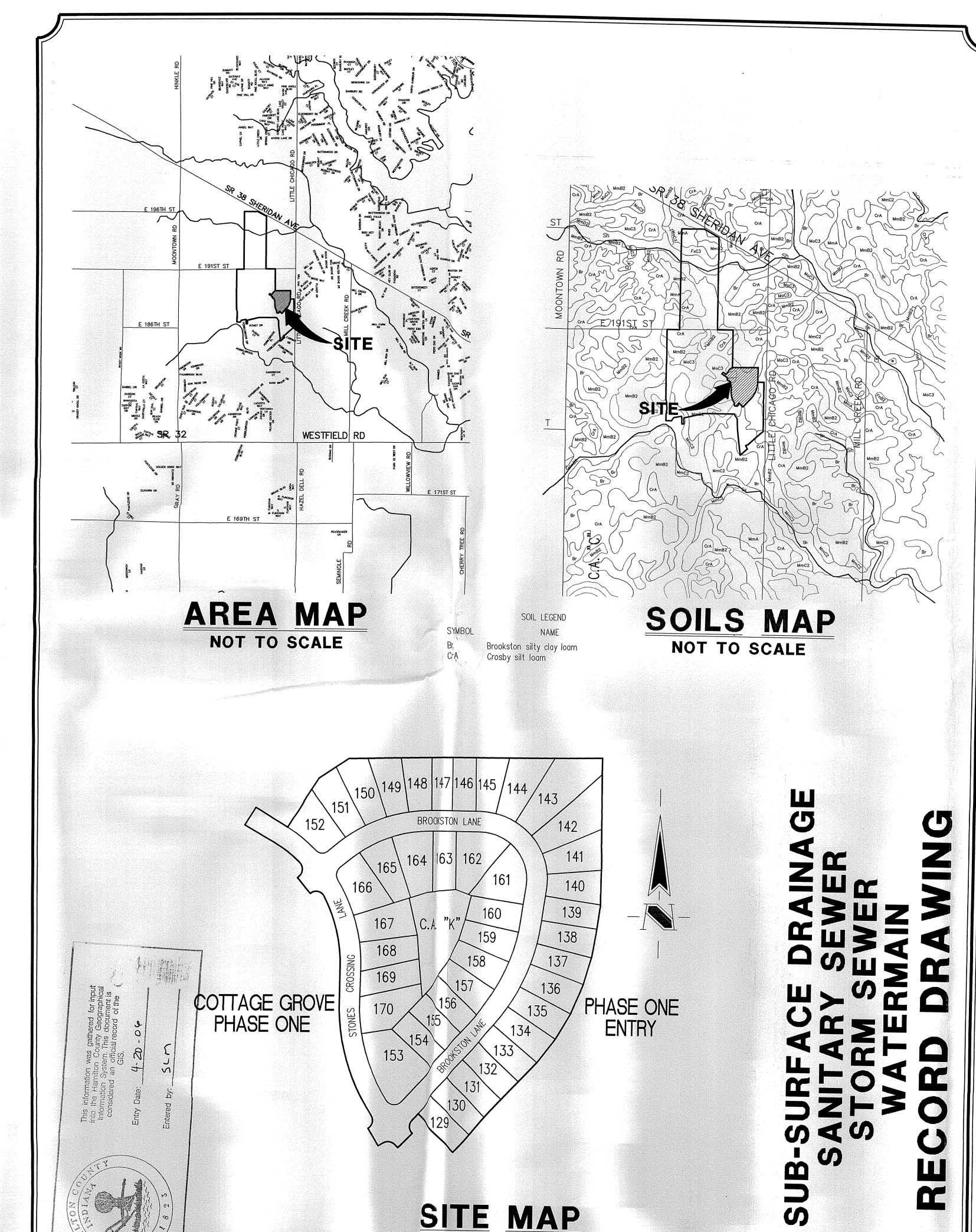
I recommend the Board approve the drain's construction as complete and acceptable.

Sincerely,

Kenton C. Ward

Hamilton County Surveyor

KCW/slm



SCALE: 1"=150"

This copy is from the Digital Archive of the Hamilton County Surveyor's Office; Noblesville, In 46060

SEC. 28 & 33-T19N-R4E

CONNER CROSSING OF NOBLESVILLE BROOKSTON PHASE ONE

(CONSTRUCTION PLANS)

HAMILTON COUNTY NOBLESVILLE, INDIANA

DEVELOPER:

ZONING: R1/PD

PRIMROSE DEVELOPMENT, L.L.C.

1016 3RD. AVENUE, SW SUITE 100 CARMEL, INDIANA 46032 [317] 846-6641 **CONTACT: JIM WHITE**

Struture	# Struture Type	Neenah Casting Type	East Jordan Casting Typ
693	Storm Manhole Type K	R-1772-C	1022-2
698	Catch Basin Type A	R-3501-TR	7495M1
699	Inlet Type A	R-3501-TL	7495M2
700	Catch Basin Type A	R-3501-TR	7495M1
701	Inlet Type A	R-3501-TL	7495M2
702	Catch Basin Type A	R-3501-TL	7495M2
703	Inlet Type A	R-3501-TR	7495M1
705	Concrete End Section	N.A.	N.A.
706	Storm Manhole Type K	R-1772-C	1022-2
707	Storm Manhole Type K	R-1772-C	1022-2
708	Storm Manhole Type K	R-1772-C	1022-2
709	Concrete End Section	N.A.	N.A.
710	Catch Basin Type A	R-3501-TR	7495M1
711	Inlet Type A	R-3501-TL	7495M2
712	Catch Basin Type A	R-4342	6489
715	Concrete End Section	N.A.	N.A.
716	Catch Basin Type A	R-4342	6489
717	Inlet Type A	R-4342	6489
720	Concrete End Section	N.A.	N.A.
721	Storm Manhole Type C	R-1772-C	1022-2
722	Storm Manhole Type C	R-1772-C	1022-2
723	Storm Manhole Type C	R-1772-C	1022-2
724	Storm Manhole Type C	R-4342	6489
725	Catch Basin Type A	R-4342	6489
727	Catch Basin Type A	R-3501-TL	7495M2
728	Inlet Type A		7495M1
730	Catch Basin Type A	R-3501-TL	7495M2
731	Inlet Type A		7495M1
735	Concrete End Section	N.A.	N.A.
736	Storm Manhole Type K		1022-2
737	Concrete End Section		N.A.
710	Catch Basin Type A		7495M1
711	Inlet Type A		7495M2

OF STRUCTURE ARE LEFT INTACT OR CHANGE TO A MANHOLE

CHECKED BY: _____ DATE CHECKED:

ANY TYPE "A" STORM STRUCTURE IN WHICH

PERPENDICULAR TO THE STRUCTURE SHALL

BE INCREASED IN SIZE SO THAT THE CORNERS

INCOMING OR OUTGOING PIPES ARE NOT

08/14/02 BET ALL SHEETS 09/03/02 BET C101-C701

08/04/03 BET C100-C102 & C601-C603

PROJECT ENGINEER:

7/26/04 BET "RECORD DRAWNG"

	INDEX
SHEET No.	DESCRIPTION
C100	COVER SHEET
C101	DEVELOPMENT PLAN
C102	EROSION CONTROL PLAN
C201-C203	STREET PLAN AND PROFILE
C301	INTERSECTION DETAILS
C302	TRAFFIC CONTROL AND SIGNAGE PLAN
C401-C402	SANITARY SEWER PLAN & PROFILE
C601-C603	STORM SEWER PLAN & PROFILE
<u>C701</u>	WATER DISTRIBUTION PLAN
<u>C801</u> —C811	NOBLESVILLE DETAILS
C812	GENERAL DETAILS
C813	EROSION CONTROL DETAILS

_	STREET SUMMAR				
	Name Lgth of Street (feet) Length of Street (miles)				
-	Stones Crossing Lane	1006	0.19		
4	Brookston Lane	1623	0.31		
	Total	2629	2.50		
1					
1					
\dashv					

Neenah Casting Type East Jordan Casting pe

1022 - 2

1022-2

1022 - 2

1022-2

1022-2

1022 - 2

1022-2

1022-2

1022 - 2

1022-2

1022-2

1022-2

12821 E. New Market Street Suite 100 Carmel, IN 46032 Telephone: 317.569.8112 Fax: 317.826.6410 www.schneidercorp.com

E-MAIL ADDRESS:

Architecture Civil Engineering Environmental Engineering Geotechnical Services GIS * LIS Home Builder Services Interior Design Land Surveying

Landscape Architecture

Transportation Engineering

PERIODIC REVISIONS BY THE SCHNEIDER CORPORATION. THE HOLDER IS RESPONSIBLE FOR VERIFYING THAT THESE DOCUMENTS ARE THE MOST CURRENT PRIOR TO USE No. 0000075 STATE OF

SANITARY STRUCTURE TABLE

Struture Type

Sanitary Manhole Type A R-1772-(Sanitary Manhole Type A R-1772-C

426 Sanitary Manhole Type A R-1772-C

427 Sanitary Manhole Type A R-1772-C

Sanitary Manhole Type A R-1772-C

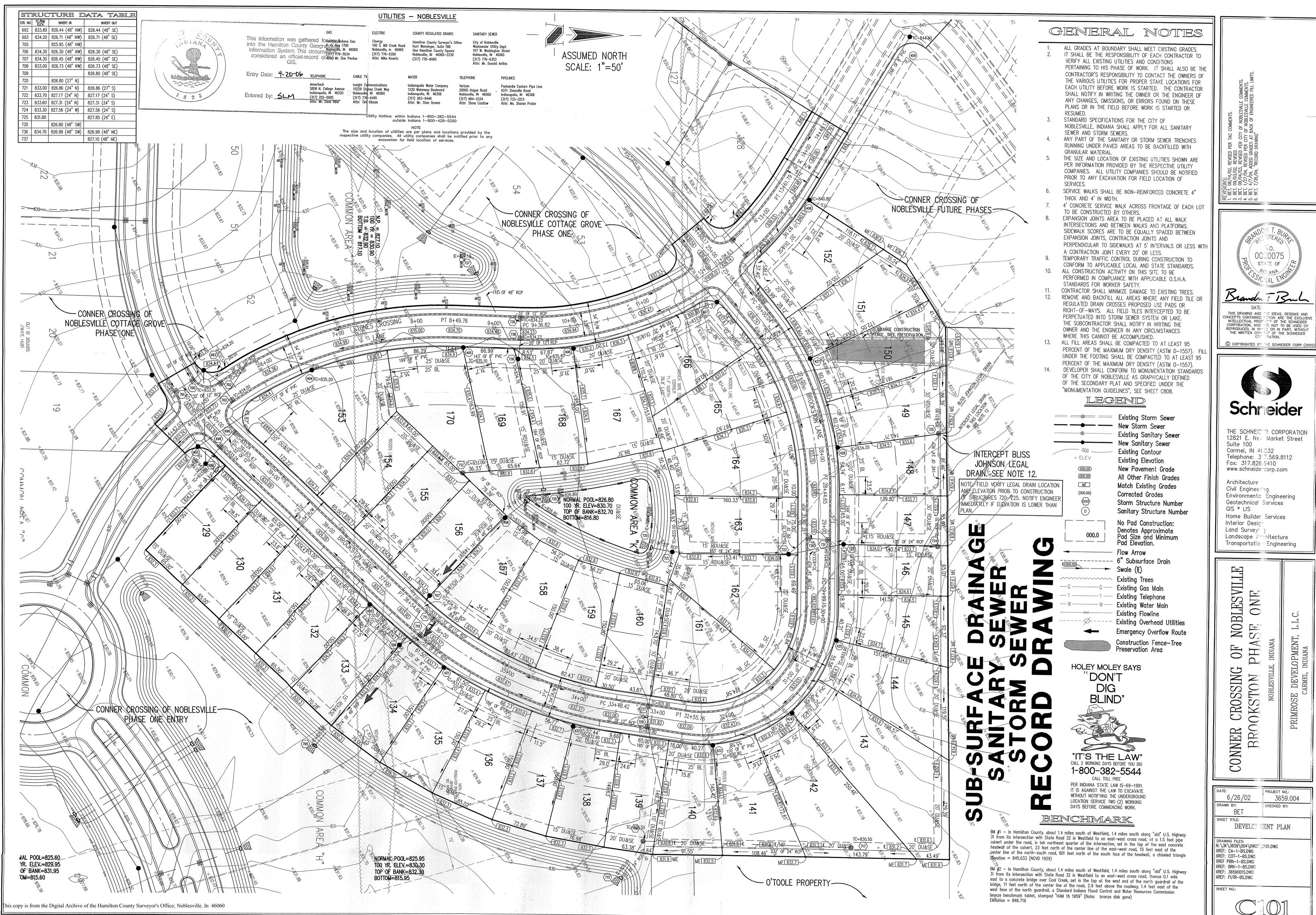
bburke@schneidercorp.com THIS DRAWING AND THE IDEAS, DESIGNS AND CONCEPTS CONTAINED HEREIN ARE THE EXCLUSIVE INTELLECTUAL PROPERTY OF THE SCHNEIDER CORPORATION AND ARE NOT TO BE USED OR REPRODUCED IN WHOLE OR IN PART, WITHOUT THE WRITTEN CONSENT OF THE SCHNEIDER CORPORATION.

. MOIANA. DATE:

THESE DOCUMENTS ARE SUBJECT TO

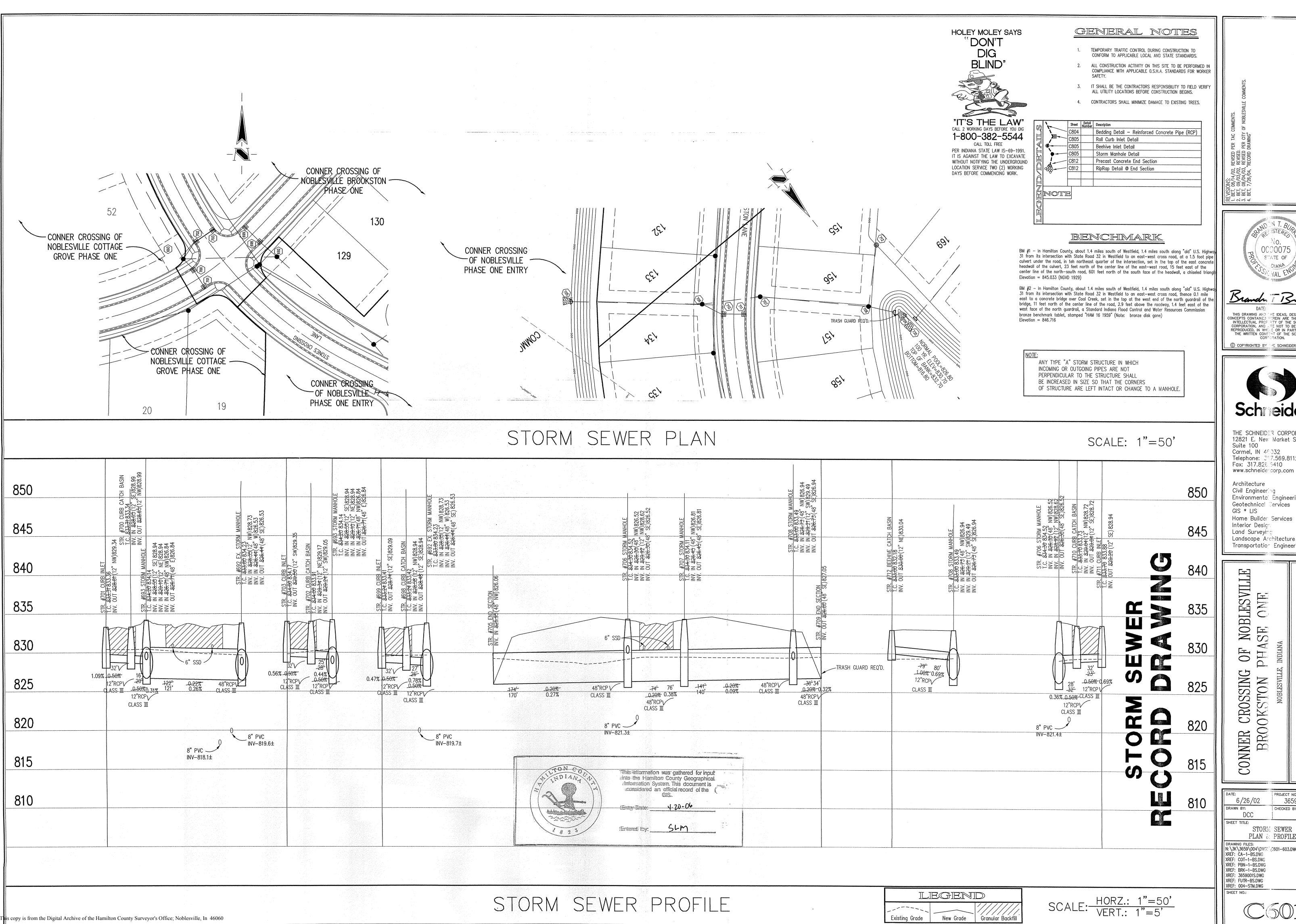
© 2002, The Schneider Corporation


JOB No. 3659.004





THE SCHNEIDER CORPORATION





THIS DRAWING AND THE IDEAS, DESIGNS AND CONCEPTS CONTAINED MEREIN ARE THE EXCLUSIVE INTELLECTUAL PROPIETTY OF THE SCHNEIDER CORPORATION, AND ARE NOT TO BE USED OR REPRODUCED, IN WHOLE OR IN PART, MITHOUT THE WRITTEN CONSENT OF THE SCHNEIDER CORPORATION.

© COPYRIGHTED BY WE SCHNEIDER CORP. (200



THE SCHNEIDER CORPORATION 12821 E. New Market Street Suite 100 Carmel, IN 46032 Telephone: 317.569.8112 Fax: 317.826.6410

Architecture Civil Engineering Environmental Engineering Geotechnical Pervices GIS * LIS

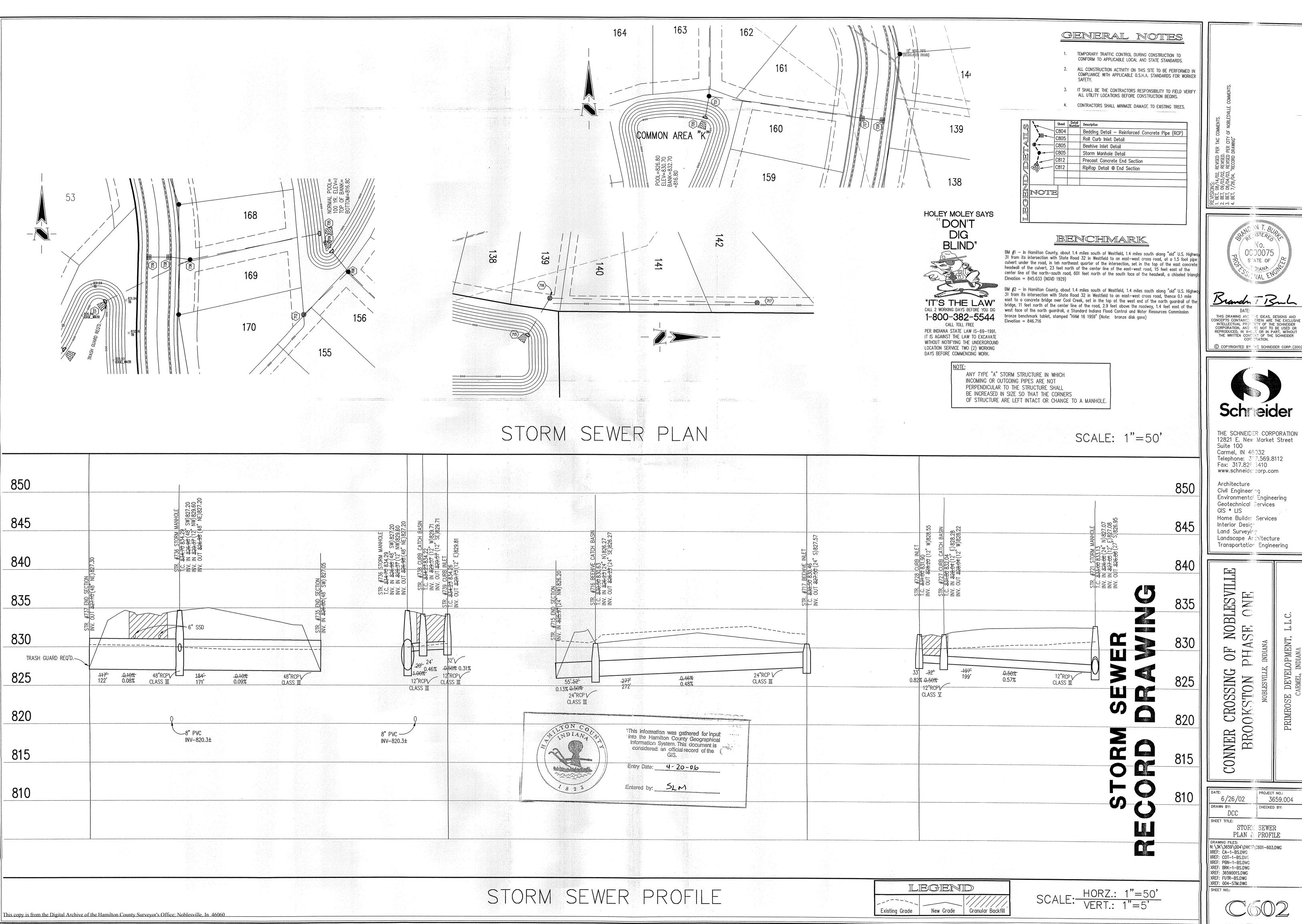
Home Builder Services Interior Design Land Surveyin Landscape Architecture

Transportation Engineering

NOBLESVILLE ASF ONF OF PH/

	1.50
DATE:	PROJECT NO.:
6/26/02	3659.004
DRAWN BY:	CHECKED BY:
DCC	- No. of the contract of the c
SHEET TITLE:	
STORM	SEWER

PLAN & PROFILE DRAWNG FILES:
N: \3K\3659\004\DWGE\C601-603.DWG
XREF: CA-1-BS.DWG
XREF: CD-1-BS.DWG XREF: PBN-1-BS.DWG XREF: BRK-1-BS.DWG



Suite 100 Carmel, IN 46032 Telephone: 317.569.8112 Fax: 317.826.3410 www.schneide:corp.com

Architecture Civil Engineering
Environmental Engineering Geotechnical Services GIS * LIS Home Builder Services Interior Design Land Surveying

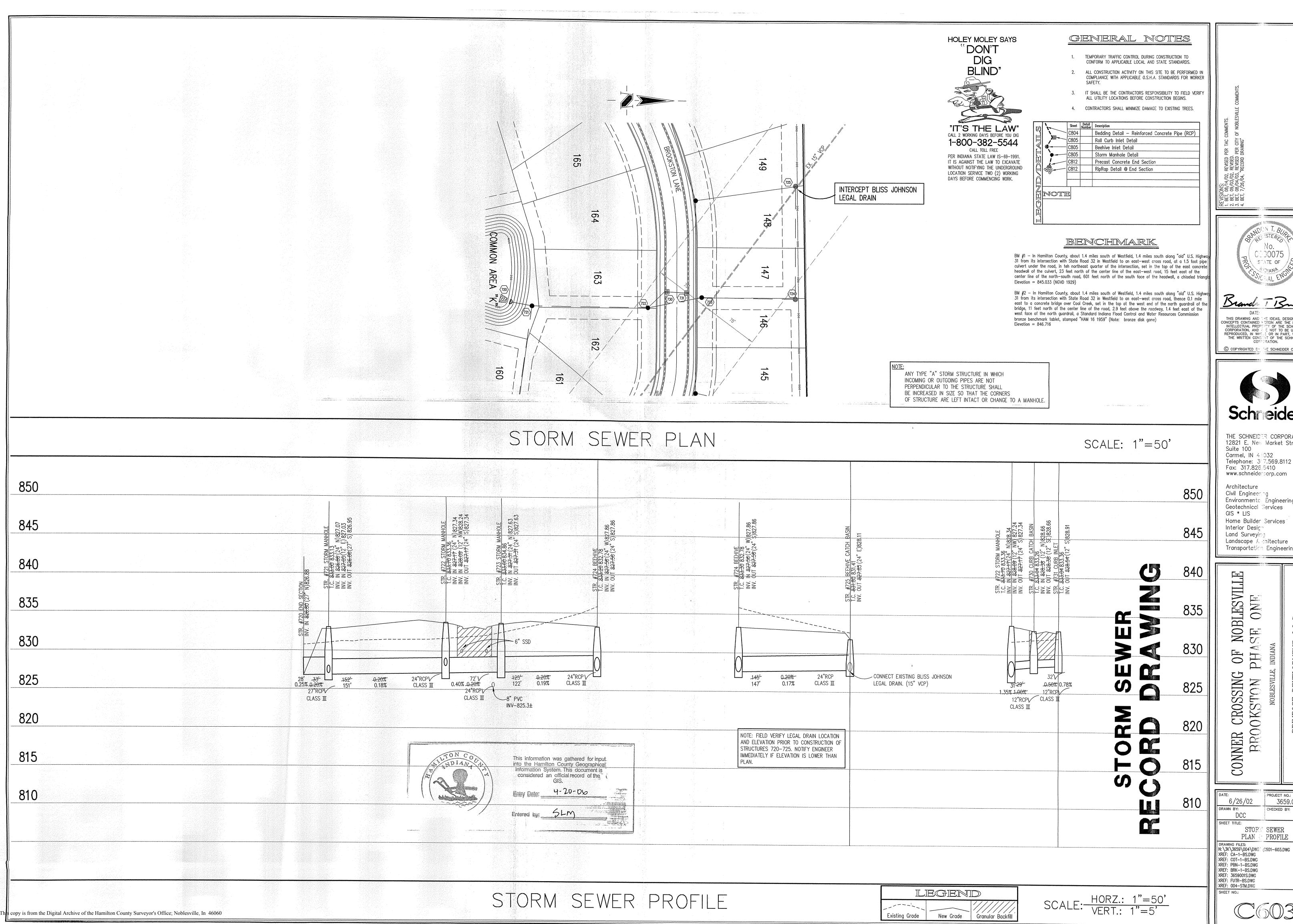
Landscape Architecture Transportation Engineering

NOBLESVILLE ASE ONE OF PHA

PROJECT NO .: 6/26/02

3659.004 STORM SEWER PLAN & PROFILE

DRAWNG FILES:
N: \3K\3659\004\DWCS\C601-603.DWG
XREF: CA-1-BS.DWG
XREF: COT-1-BS.DWG
XREF: PBN-1-BS.DWG
XREF: BRK-1-BS.DWG
XREF: 3659001S.DWG





THIS DRAWING AND THE IDEAS, DESIGNS AND CONCEPTS CONTAINED FEREIN ARE THE EXCLUSIVE INTELLECTUAL PROPERTY OF THE SCHNEIDER CORPORATION, AND A E NOT TO BE USED OR REPRODUCED, IN WHOLE OR IN PART, WITHOUT THE WRITTEN CONSTRUT OF THE SCHNEIDER CORPORATION.



THE SCHNEIDER CORPORATION 12821 E. New Market Street Carmel, IN 4:032 Telephone: 3 7.569.8112 Fax: 317.826.5410

Civil Engineering Environmento Engineering Geotechnical Services Home Builder Services

Landscape A chitecture Transportation Engineering

PRIMROSE DEVELOPMENT, L.L.C. C. CARMEL, INDIANA

3659.004

PROFILE